





# Estudo das condições atmosféricas associadas a incêndios florestais na Ilha da Madeira

Flavio T. Couto <sup>1,2,\*</sup>, Rui Salgado <sup>1,2,3</sup>, Nuno Guiomar<sup>4</sup>

<sup>1</sup> Instituto de Ciências da Terra—ICT (Polo de Évora), Universidade de Évora, Évora, Portugal
 <sup>2</sup> Earth Remote Sensing Laboratory (EaRS Lab), Universidade de Évora, Évora, Portugal
 <sup>3</sup> Departamento de Física, Escola de Ciências e Tecnologia, Universidade de Évora, Évora, Portugal
 <sup>4</sup> MED-Mediterranean Institute for Agriculture, Environment and Development, IIFA, Universidade de Évora, Évora, Portugal
 \* E-mail: fcouto@uevora.pt



## OUTLINE

1. Introduction

#### 2. Study Region, Case Studies and Numerical Modelling

- 2.1. Study Region
- 2.2. Case Studies (Historical Events)
- 2.3. Numerical Simulations and Model Validation

#### 3. Results

3.1. Synoptic Environment

#### 3.2. Mesoscale Environment and Fire Weather Conditions

3.2.1. Period 1: 12 and 13 August 2010

3.2.2. Period 2: 18 and 19 July 2012

3.2.3. Period 3: 08 to 10 August 2016

#### 4. Conclusions



MDPI

rticle

Forest Fires in Madeira Island and the Fire Weather Created by Orographic Effects

Flavio T. Couto <sup>1,2,\*</sup>, Rui Salgado <sup>1,2,3</sup><sup>(0)</sup> and Nuno Guiomar <sup>4</sup><sup>(0)</sup>

<sup>1</sup> Instituto de Ciências da Terra—ICT (Polo de Évora), Universidade de Évora, Rua Romão Ramalho, 59, 7000-671 Évora, Portugal; rsal@uevora.pt

- <sup>2</sup> Earth Remote Sensing Laboratory (EaRS Lab), Universidade de Évora, Rua Romão Ramalho, 59, 7000-671 Évora, Portugal
- <sup>3</sup> Departamento de Física, Escola de Ciências e Tecnologia, Universidade de Évora, Rua Romão Ramalho, 59, 7000-671 Évora, Portugal
- <sup>4</sup> MED—Mediterranean Institute for Agriculture, Environment and Development, Instituto de Investigação e Formação Avançada, Universidade de Évora, 7006-554 Évora, Portugal; nunogui@uevora.pt
- Formação Avançada, Universidade de Evora, 7006-5.
  \* Correspondence: fcouto@uevora.pt

### 1. Introduction



#### **Motivation**

Forest fires are becoming more and more common and destructive, with several factors affecting their behaviour.

#### Challenge

Identifying **fire weather conditions** exacerbated by **local effects** at the surface may be useful for specific regions, where fire danger can be directly linked to these factors.

#### Goal

Under the CILIFO framework, namely in the context of characterization of meteorological environments that favour the evolution of significant large and extreme fires, this study aims to identify the atmospheric conditions associated with forest fires that have occurred in complex terrain landscapes of Madeira Island using convection-permitting simulations.



#### 2.1. Study Region

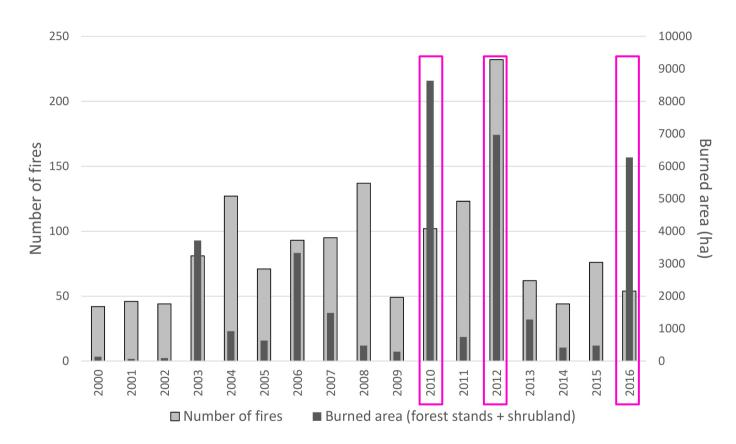
**Madeira** is a Portuguese island located in the North Atlantic Ocean at 32°75 N and 17°00 W. It is the largest island of the archipelago with approximately 740 km<sup>2</sup>, with an east-west elongated form, and a central mountain chain characterised by deep valleys, cliffs, and peaks up to above 1800 m in the eastern region.





Forest fires may be observed in the island during the summertime.

#### 2.2. Case Studies (Historical Events)



15 years period

The years 2010, 2012 and 2016 stand out clearly from the remaining years, with more than 6000 ha of burnt forests and shrubland.

These three years were then selected to be analysed in terms of **fire weather conditions**.

Annual distribution of the number of fires and burned area affecting forest stands and shrubland between 2000 and 2016.


#### 2. Study Region, Case Studies and Numerical Modelling

The events occurred in the following periods:

Fires occurred mainly in the Madeira **highlands**, namely over the central part of the island in the eastern peak.

Forest fires in the extreme west and southern slope regions, and in larger extension in the extreme east of the island.



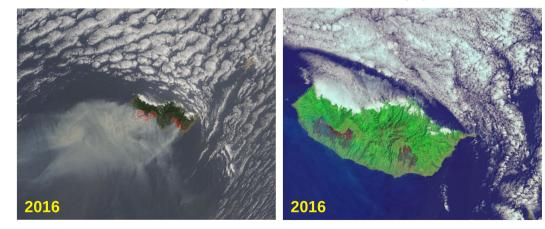


(a)

(**b**)

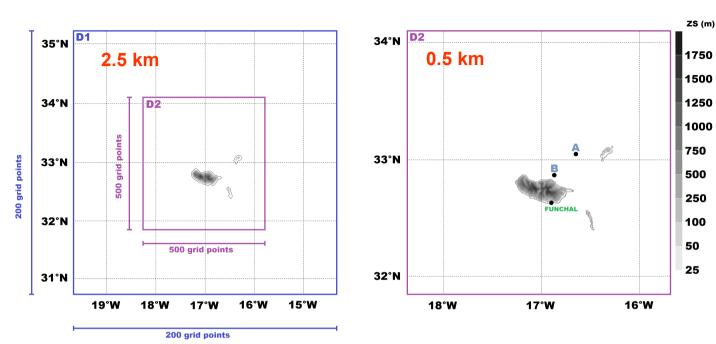
Fires in the southern slope and affected the foothills of the island. namely the wildland-urban interface near the Funchal city in the southeastern region,

Caused three fatalities, more than 300 houses destroyed, a thousand displaced people.



(**d**)





#### 2.3. Numerical Simulations and Model Validation

Standard physical and dynamical configuration

Parametrization	2.5 km	0.5 km
Convection	-	-
Shallow Convection	EDKF	-
Turbulence	1D	3D
Cloud microphysics	ICE3	ICE3

Horizontal dimension: Two nested domains.

**D2.5km:** 200x200 grid points. **D0.5km:** 500x500 grid points.

Vertical dimension: 50 levels.

**Initial fields:** ECMWF analysis updated each 6 h.

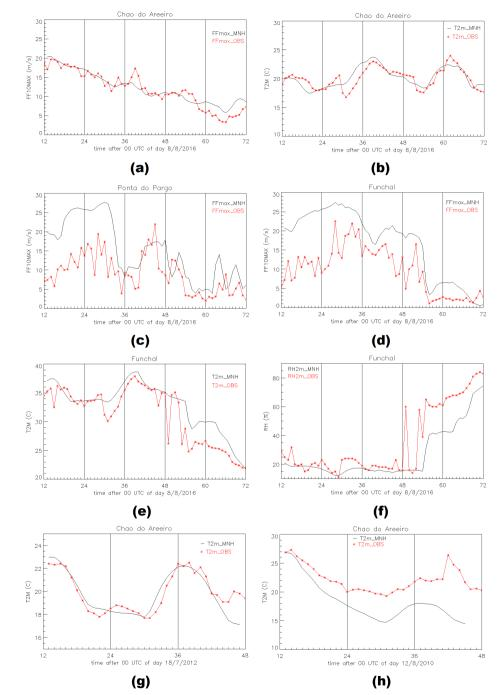
Such a configuration was chosen in order to assess the **prevailing weather conditions** encompassing the fire events. The **interactions between the fires and the atmosphere were not taken into account** in the experiments.

#### 2. Study Region, Case Studies and Numerical Modelling

The model validation is made from a point to point comparison between observed and simulated time series. The meteorological variables verified were wind gusts, wind direction, air temperature at 2 m, and relative humidity at 2 m.

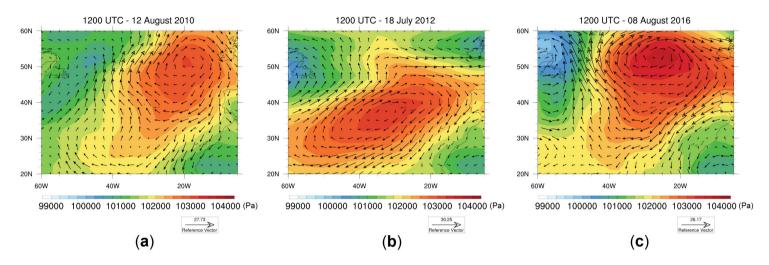
In the Areeiro station (Fig 5h), the model captures the air temperature behaviour along the period, but with a significant underestimation of the observed values. The higher observed temperatures may be a consequence of the wildfire that occurred precisely in this region, whose effects were not taken into account by the model.

Plots for three different meteorological stations: Areeiro (lat: 32.72, lon: -16.91), Ponta do Pargo (lat: 32.81, lon: -17.26) and Funchal (lat: 32.64, lon: -16.89).



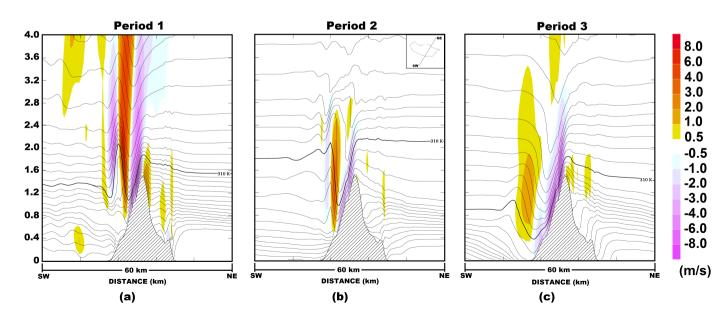
#### **Results**

#### 3.1. Synoptic Environment



The **Azores Anticyclone** was the typical synoptic system over the North Atlantic Ocean inducing the north-easterly airflow towards the island in its coastal zones (eastern side). As it remains almost stationary, the fair weather was maintained over the region for several days.

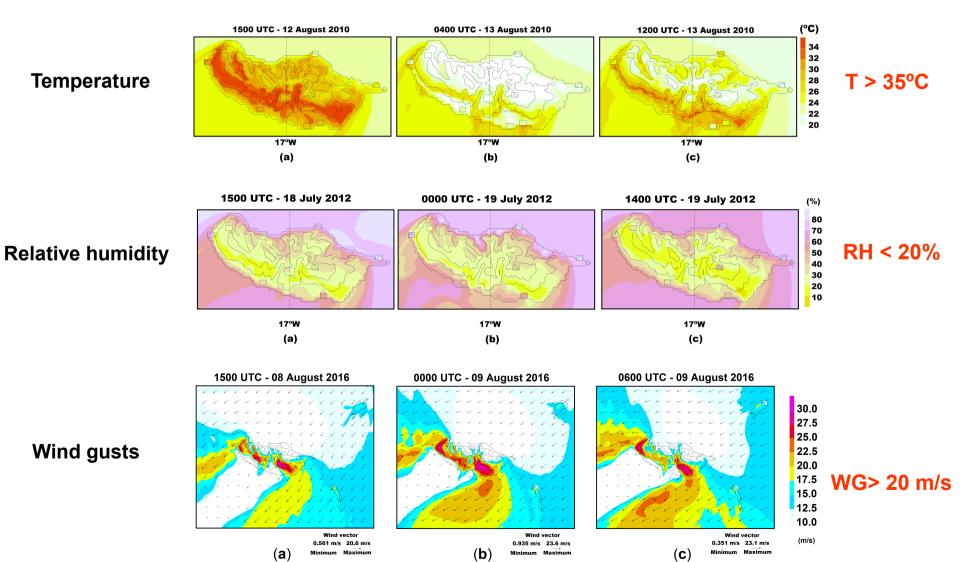
#### 3.2. Mesoscale Environment and Fire Weather Conditions



Over the island, the downward motion created by the local orography at the southern slopes was evident from the simulations.

#### 3.2. Mesoscale Environment and Fire Weather Conditions

The combined effect of terrain and atmospheric conditions increased fire danger by leading the maximum **temperatures** above 35 °C and **relative humidity** around 20%, exacerbated by **intense gusts**.



#### 4. Conclusions

The simulations showed that the atmospheric conditions in the southern slopes are driven by the local orography, which intensified the effects of typical anticyclone conditions prevailing over the North Atlantic Ocean.

In general, the model represented well the temperature and relative humidity at surface, despite some local over- or underestimation.

The high-resolution simulations showed fire-prone areas over the island and weather patterns related to high daytime temperatures and sometimes overnight, low humidity, and strong wind gusts that favour fire growth. The absence of precipitation is another factor contributing for this propitious condition to fires over the island.



Fondo Europeo de Desarrollo Regional

# **Obrigado!**

